

EDMONTON

EXHIBITION LANDS

Planning Framework

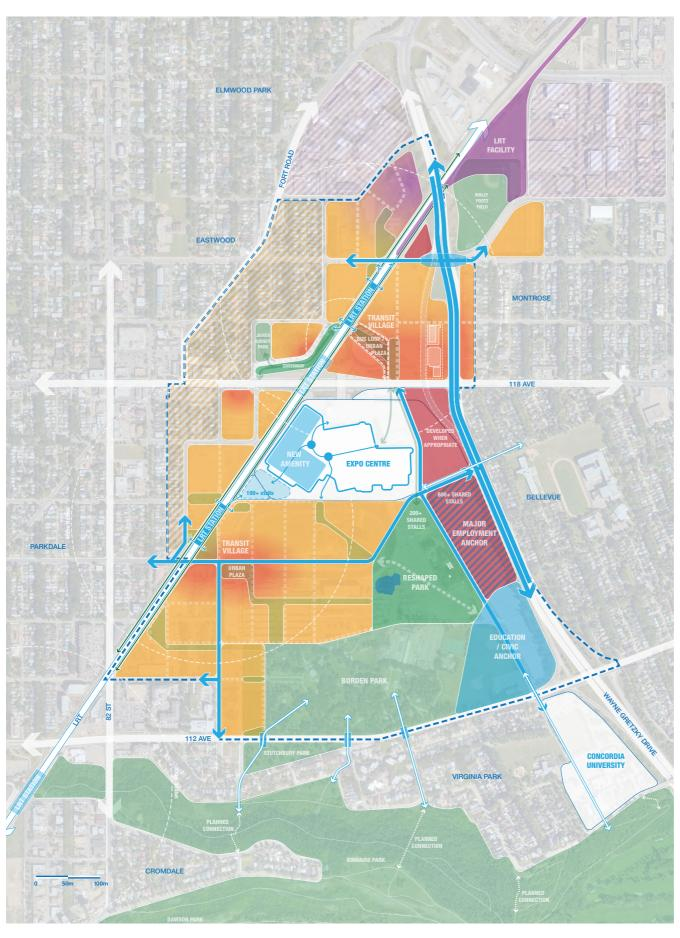






ABOUT THE EXHIBITION LANDS

Creating a new vision for a community in the heart of Edmonton offers an unprecedented city-building opportunity.



As the City's second largest urban infill site, the Exhibition Lands Redevelopment offers a rare opportunity for Edmonton. With over 200 acres of urban land bordered by multiple existing neighbourhoods, the site is in a premier location close to downtown, transit, vibrant green spaces and the river valley.

Project Aims:

- Create the vision, guiding principles, policies, and redevelopment concept to transform the area over the next 20-30 years
- Create an implementation plan for short, medium and longterm priorities

We want your input on the Draft Planning Framework that will set a new long-term vision for Exhibition Lands.

The Planning Framework policies will guide all future development on the site.



COMMERCIAL / EMPLOYMENT
CIVIC / EDUCTION ANCHOR
COMMERICAL / EMPLOYMENT

COMMERICAL / EMPLOYMENT ANCHOR

INCREMENTAL INFILL GROWTH

GREEN SPACE

LIGHT INDUSTRY / LRT FACILITY

// INCREMENTAL INDUSTRIAL GROWTH

GRADE ORIENTED / CONDO-APARTMENT

50% / 50% 3,500

8,500

TIMELINI

4,200 (post-constr.)

20-30 years

57 ha 46 ha (City Owned

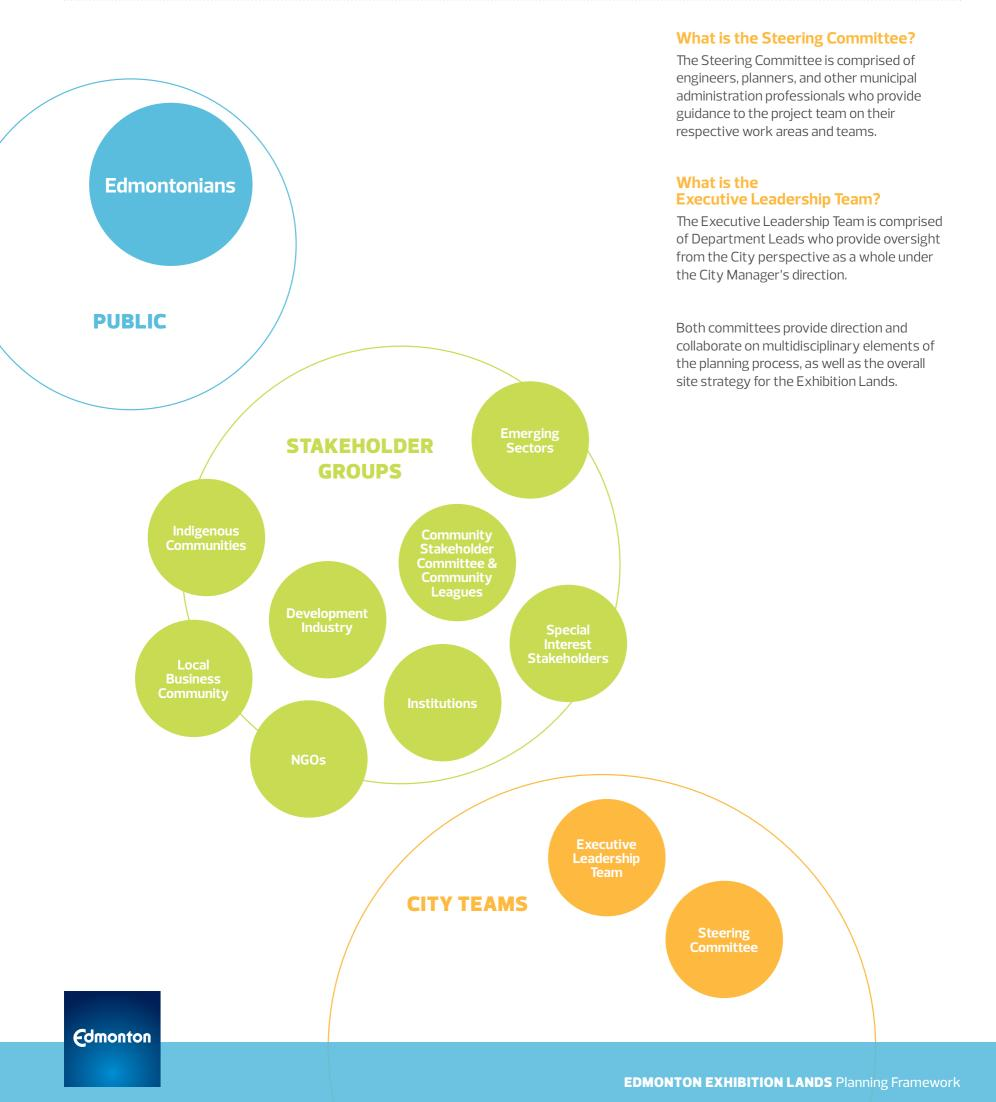
PROJECT PROCESS

Edmonton

PHASE 1: Fall 2017 — Spring 2018 **PHASE 4:** Winter – Spring 2019 PHASE 3: Summer - Fall 2018 **PHASE 2:** June 2018 **DEVELOP DUE DILIGENCE** INITIATION **IDEA GENERATION** REFINE Phase 1 included a call for ideas through the In Phase 2, the Project Team assessed all the In Phase 3, the Project Team created a In Phase 4, a preferred concept was shortlist of development concepts using a selected and refined. This concept was site through a formal Request for Expressions ideas according to feasibility, alignment with of Ideas (RFEOI) and a public web portal. project principles and other City priorities. review that included market analysis and approved by Council in April 2019. The EDMONTON EXHIBITION LANDS
PLANNING FRAMEWORK Edmontonians gave feedback on the submitted evaluation criteria. Edmontonians were then Project Team then refined the concept and developed policies, which are being shared ideas at workshops in June. asked to provide their feedback on the four with stakeholders and Edmontonians. shortlisted concepts. Guiding **Best Practice** 4 INITIAL **PREFERRED** Principles Review **CONCEPTS CONCEPT IDEAS**+ nfrastructure mprovements **FEEDBACK Technical Analysis** Edmontonians Major Anchor Opportunitie **DRAFT POLICY DIRECTION POLICIES** Market **Analysis** Private Development Opportunities Initial Engagement Online Survey JUN 2017 Public Idea **Draft Planning EDMONTONIANS** Engage Public Idea **Public Concept** Framework Review Edmonton Review Generation Review Web Portal + RFEOI Workshop Workshops Workshops Workshops **STAKEHOLDERS Urban Planning** Steering Stakeholder Stakeholder Steering Committee Stakeholder Symposium Executive City Council + Industry Workshops Leadership Workshops + Executive Workshops Committee Committee Meeting **Walking Tour** Team Leadership Team APR 2018 JUL 2018 AUG 2018 SEP 2018 JUN 2019 JUN 2018 SEP 2018 FEB 2019

WHO HAVE WE HEARD FROM?

From local stakeholder groups and City teams to Edmontonians, there are many people helping to drive the Exhibition Lands project forward.



CONCEPTS REVIEW

WHAT DID WE HEAR?

Through past public engagement opportunities, we heard many perspectives on the four preliminary development concepts for the Exhibition Lands.

Public Concept Review

At the workshop on September 18, 2018 and through an online survey, Edmontonians shared their thoughts on the components of the four preliminary development concepts for the site.



181Attendees



1,450Online Survey Participants



526Concept
Comments



499Dots Placed

Concept Feedback Summary

Baseline

- + Not visionary/innovative enough
- + Not enough community benefit

Connected Community



+ Like education & employment anchors



All-in (Civic Anchor)

- + Like large civic/education anchor
- + Like expansion of Borden Park



All-in (Regional Park)



+ Like expansion of Borden Park









Policy Directions

At the workshop on September 18, 2019, Edmontonians shared their thoughts on initial policy directions.

Pedestrian Connectivity & Walkability

Connected Parks & Open Spaces

Gathering & Event Spaces

Training Centre/ Educational Facilities

Recreation Opportunities

Mixed Use Development

Heritage Preservation

Food Security & Urban Agriculture

Pedestrian Scale Design

Indigenous Representation

Multi-purpose Spaces







PLAN COMPONENTS

City Goals

In June 2018, Council approved an aspirational vision for Edmonton in 2050. This included four 10-year strategic goals to help achieve the vision.

Project Guiding Principles

Informed by over 2300 public responses and endorsed by the Urban Planning Committee, these Guiding Principles are the foundational values of the Planning Framework. The Guiding Principles align with the City's 2015 Goals.

Key Concept Elements

From public and stakeholder feedback on four preliminary concepts, three main elements were considered most important to incorporate into the final concept.

Planning Framework

The Planning Framework establishes the new vision for the Exhibition Lands through policy. The Planning Framework is divided into three main policy areas: Land Use, Mobility, and Open Space.

Urban Places

Incorporate viable and creative ideas for redevelopment to leverage the site's scale, location and assets.

Foster compact urban development.

Climate Resilience

Advance the **sustainability and resilience** of our environment.

Support all transportation choices.

Regional Prosperity

Support neighbourhood, city and regional **economic development**.

Ensure responsible return on public investment.



Contribute to the **social**, **physical** and **mental well-being** of residents and all Edmontonians.

Celebrate local history, heritage and cultures.

TRANSIT VILLAGES

The foundation of the Exhibition Lands concept is the idea of a transit village. Transit villages are compact, mixed-use, and human scale communities. They are focused around an LRT station, open space, and a mixed use "village" node, and contain a variety of ground-oriented residential forms that creatively use space.

CIVIC/EDUCATION + EMPLOYMENT ANCHORS

A key element of the concept is the provision of land for large civic/education and employment anchors. These anchors will provide employment, recreational, and community space for people living in the transit villages and surrounding neighbourhoods.

BORDEN PARK + NEW OPEN SPACES

A major element of the concept is the reconfiguration of Borden Park and development of an interconnected network of open space throughout the Exhibition Lands site. This will provide new community amenities as well as gathering and celebration spaces.

LAND USE POLICY

The land use policy outlines the types of uses that will be included in the redeveloped Exhibition Lands and where they will be located. The policy also sets out requirements for density, built form, and required commercial frontage within each land use area.



MOBILITY POLICY

The mobility policy establishes where new transit facilities will be located and City improvements to transportation infrastructure on the site. Additionally, it identifies a hierarchy of street types and where these are located.



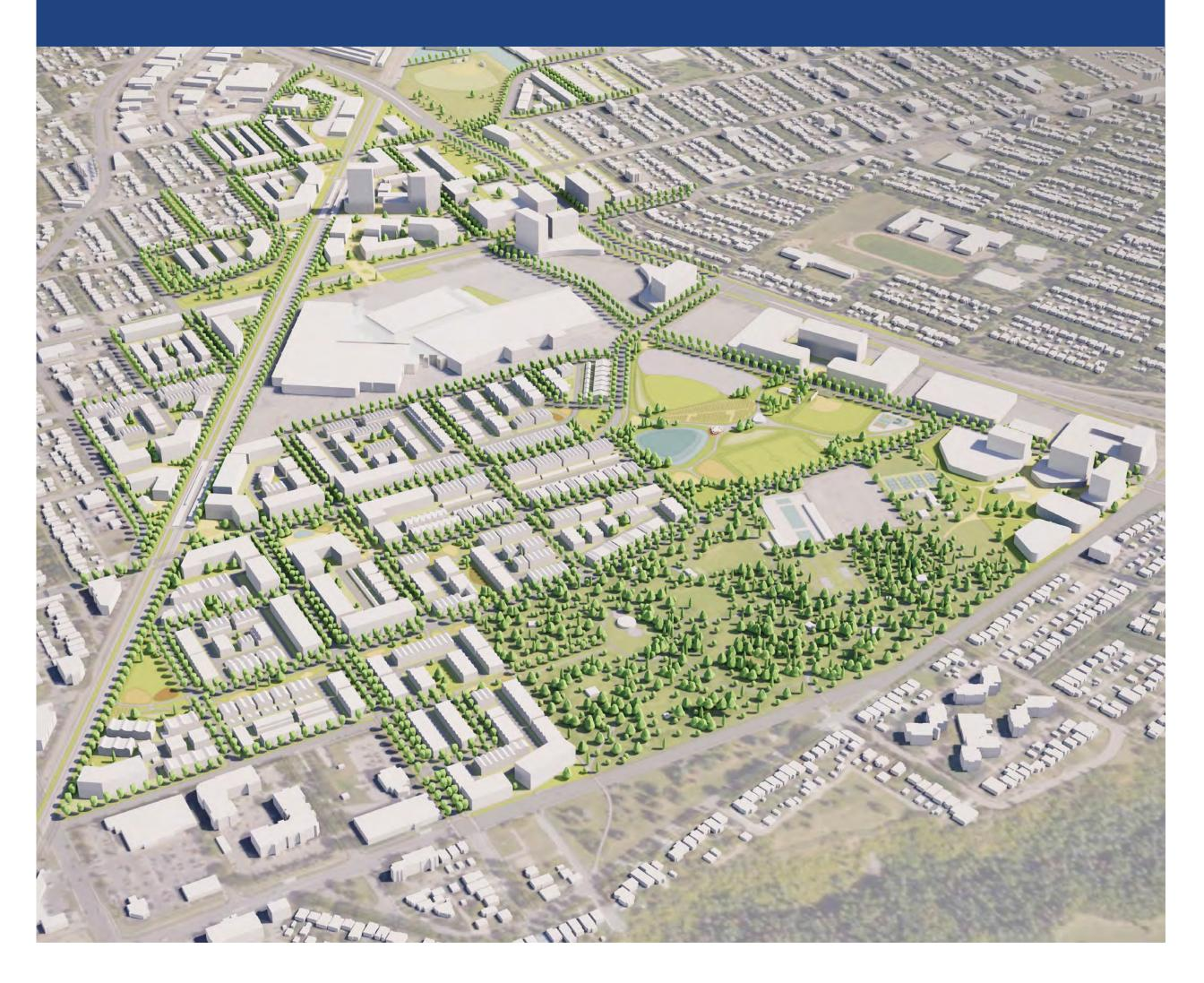
OPEN SPACE POLICY

The open space policy establishes different types of open space and where these are located on the site. It also identifies where certain amenities should be located.



A NEW VISION FOR THE EXHIBITION LANDS

Edmonton Exhibition Lands provides the space for a vibrant new urban community to take form, harnessing the area's history of gathering, proximity to nature, and transportation connections, creating new and exciting opportunities to live, work and play in the heart of Northeast Edmonton.









2 Transit Villages

The new community will have 2 atgrade LRT stations which serve as focal points of 2 transit villages: one north of 118 Avenue (to replace Coliseum Station), and one at 115 Avenue. Transit villages are compact, mixed-use, and human scale communities focused around an LRT station, open spaces, and mixed use "village" nodes. The transit villages will provide a variety of housing types, including rental apartments, condominiums, rowhouses, and duplexes.

Transit Village Urban Plaza

The urban plazas will be the central gathering places of each transit village. These spaces will be surrounded by ground floor commercial development and incorporate plenty of seating, play, vegetation, shade elements, and other elements.

Greenway Link

A network of greenway links will help connect the open space networks within the transit villages, and externally to existing communities and the river valley. These greenway links will be linear park spaces with residential frontages and a variety of local community amenities, such as small playgrounds/sports courts, urban dog parks, seating, public art, community gardens, and community food spaces/BBQs.

Fine-grained Internal Network of Local Streets + Alleys

The internal streets and alleys network in the Exhibition Lands will be compact and shared-mode. This means that throughout the site, blocks will be small and intersections will be close together. All streets and alleys will be designed to accommodate pedestrians, bikes, and vehicles.







Fine-grained Internal Network of Local Streets + Alleys

The internal streets and alleys network in the Exhibition Lands will be compact and shared-mode. This means that throughout the site, blocks will be small and intersections will be close together. All streets and alleys will be designed to accommodate pedestrians, bikes, and vehicles.

Reconfigured + Expanded Borden Park

Borden Park will be reconfigured and expanded northwards through a land swap. The new north section of the park will incorporate a variety of heritage features, gathering spaces, urban agriculture, and sports fields. Future public engagement will be conducted to refine the design of Borden Park as a cohesive whole.

6 Civic / Education Anchor

This space provides opportunity for the expansion of education uses, other institutional uses, or a large city-run civic amenity. The anchor will provide recreational and community space for people living in the transit villages and surrounding neighbourhoods that are integrated within activities of Borden Park.

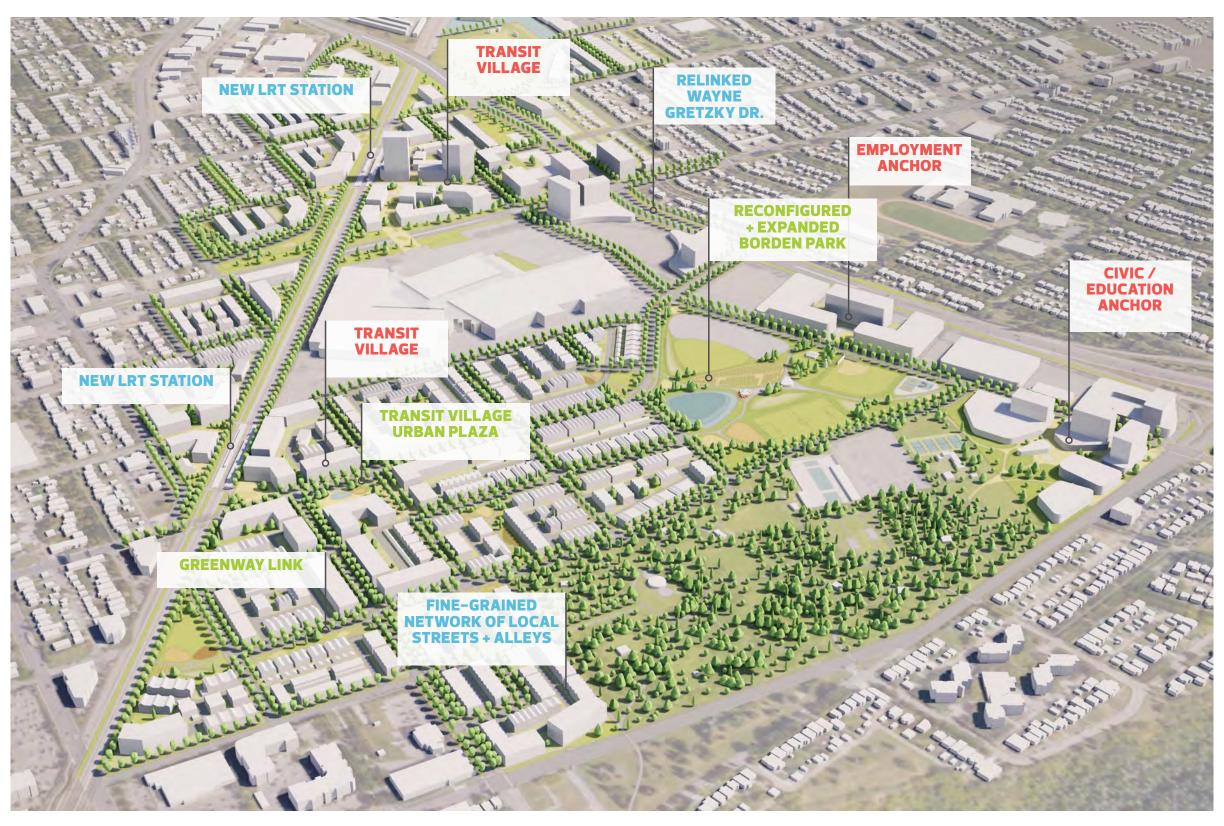
Employment Anchor

The employment anchor could include could include offices, testing/training facilities, or other employment uses to provide local jobs and help diversify Edmonton's economy.

Re-Linked Wayne Gretzky Drive

The currently separated lanes of Wayne Gretzky Drive will be re-joined to create an urban boulevard, opening up additional mixed use development opportunity in the north end of the site.

KEY COMPONENTS



LAND USE O MOBILITY



OPEN SPACE



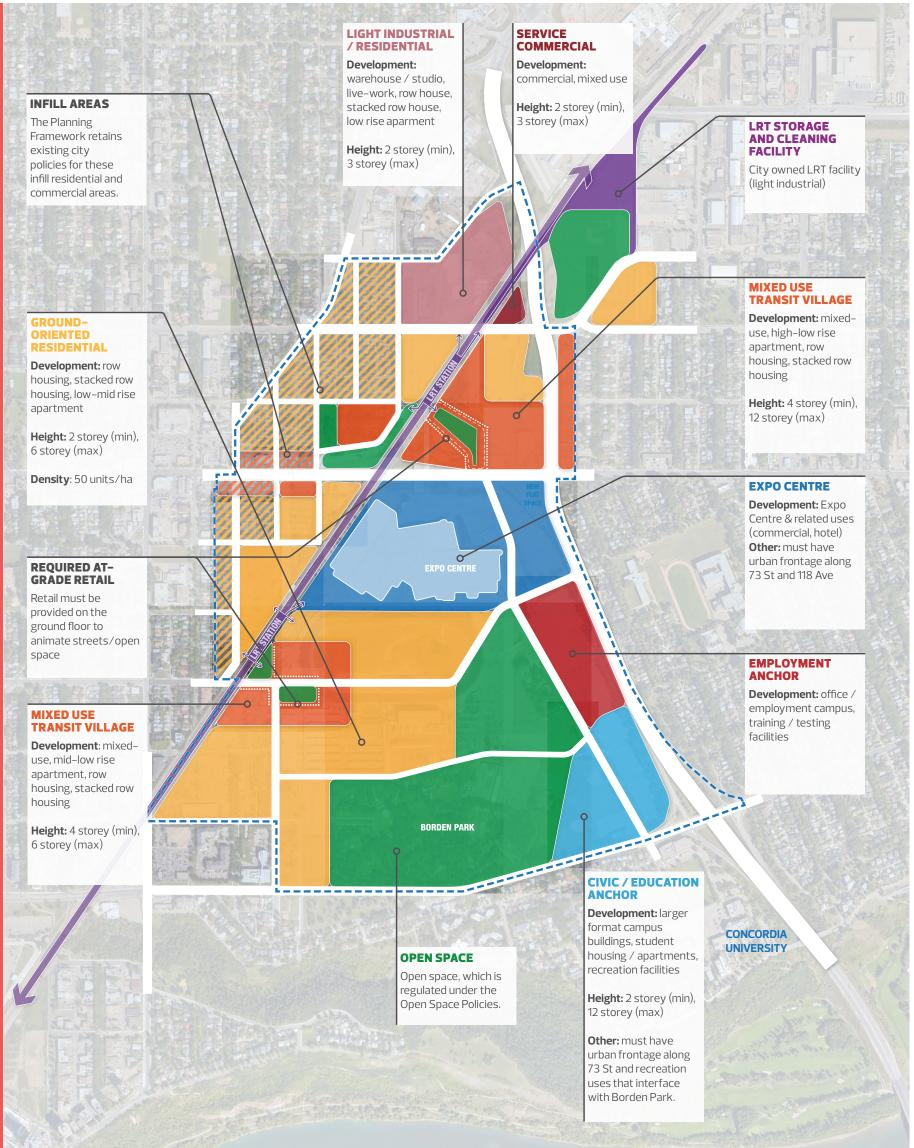
LAND USE

The land use policies determine what types of buildings and uses can be developed where. This is done through the establishment of Land Use Districts.

Each Land Use District has its own policies for uses, built form, parking, and density.

Objectives:

- To develop compact, innovative, mixed use transit villages that foster healthy, sustainable, urban communities
- 2. To ensure a range of housing and unit types are provided to meet the diverse needs of Edmontonians
- 3. To reserve land for Civic / Education and Employment Anchors that will diversify Edmonton's economy
- 4. To integrate and enhance the function of the Expo Centre as part of the Exhibition Lands redevelopment





Low Density





High-rise

WHAT DO YOU THINK?

KEY COMPONENTS



2 Transit Villages



Civic / Education Anchor



Employment Anchor

GENERAL POLICIES

- Consider TOD + Urban Infill Guidelines
- + Require bike parking for all residential development
- Encourage underground parking; surface parking + servicing must be screened
- + Provide a mix of housing forms and unit types to cater to different household/income types

What do you like about the proposed land use districts?

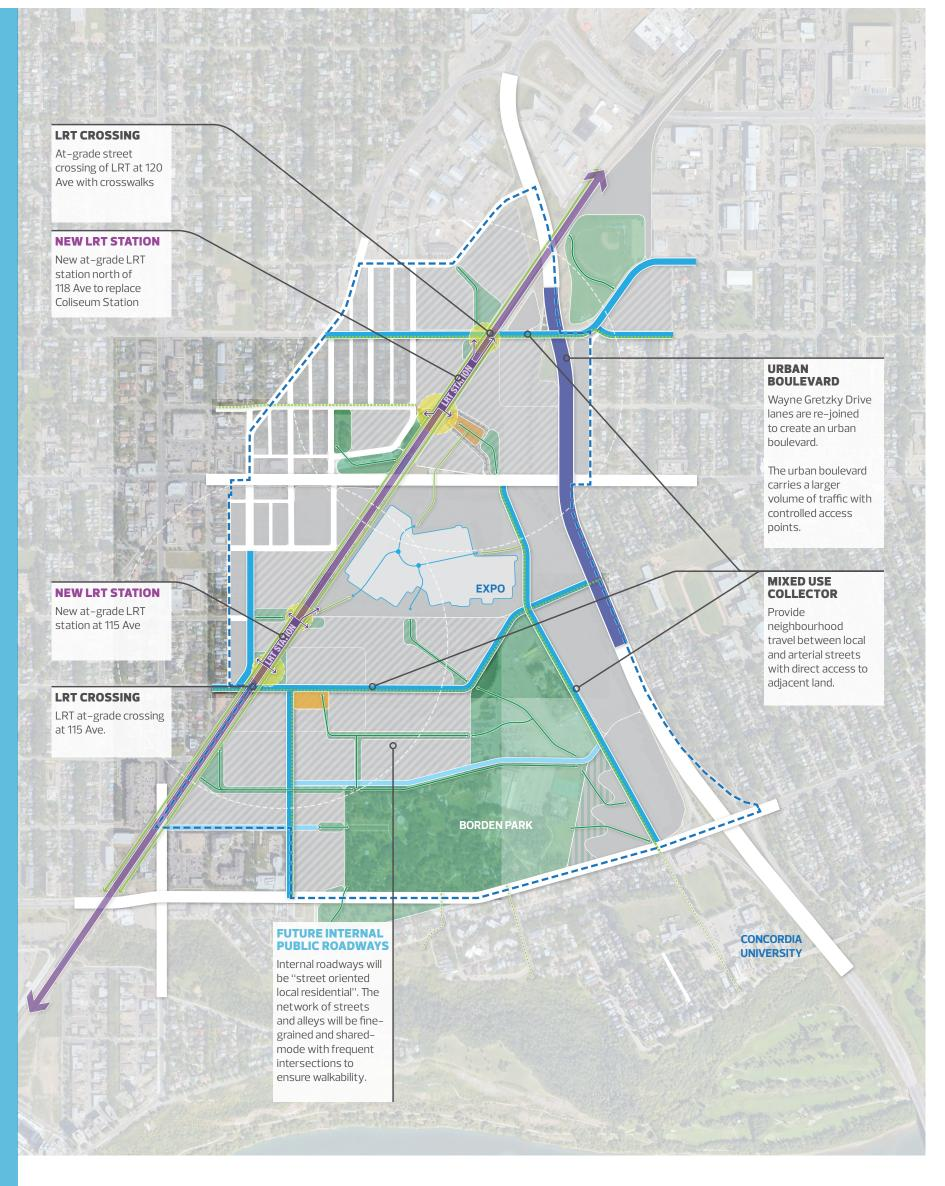
Do you have any concerns about the proposed land use districts?

MOBILITY

The mobility policy establishes where new transit facilities will be located and City improvements to transportation infrastructure on the site. Additionally, it identifies a hierarchy of street types and where these are located.

Objectives:

- 1. To re-link the Exhibition Lands to surrounding communities
- 2. To ensure a fine-grained, walkable network of local streets
- 3. To support all modes of transportation through welldesigned shared streets, transit infrastructure, and multi-use pathways



FUTURE INTERNAL PUBLIC ROADWAYS





URBAN BOULEVARD

MIXED USE COLLECTOR

WHAT DO YOU THINK?

KEY COMPONENTS





2 New LRT Stations



Rejoin lanes of Wayne Gretzky Drive



2 New LRT Crossings



Connected Multi-Use Pathways



Fine-grained Internal Street Network

GENERAL POLICIES

- Consider Complete Streets
 Guidelines
- + Consider Main Streets Guidelines
- Consider Bicycle Transportation Strategy

All public roads and alleys

- Must be fine-grained (intersections are close together)
- Encouraged to provide "reverse alleys" to support residential fronting onto park space
- + Design as shared mode streets

What do you like about the the proposed street types and infrastructure improvements?

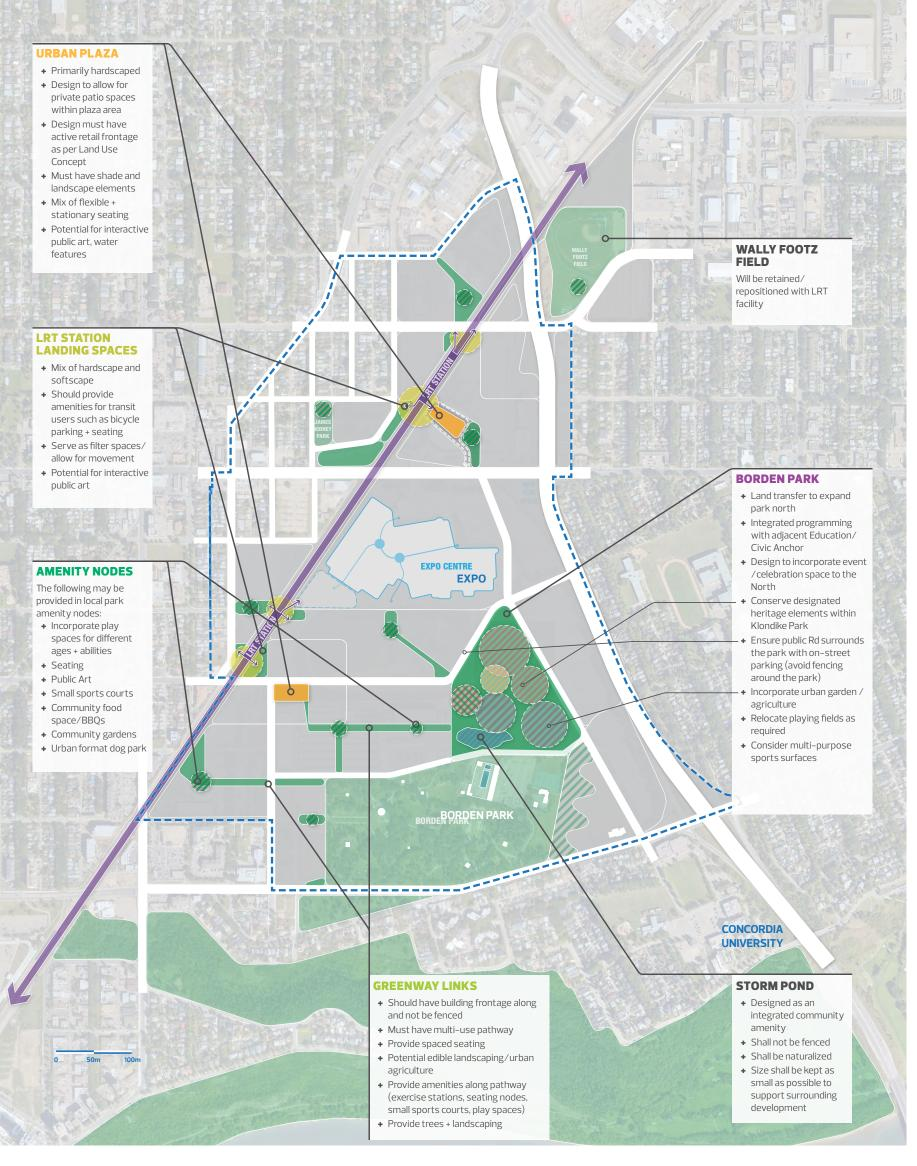
Do you have any concerns about the the proposed street types and infrastructure improvements?

OPEN SPACE

The open space policy establishes different types of open space and where these are located on the site. It also identifies where certain amenities should be located.

Objectives:

- To base all development around a vibrant network of interconnected public streets and open space
- To provide a range of local wellness, gathering, and recreational opportunities
- 3. To celebrate history, culture, and diversity through the design and programming of open space







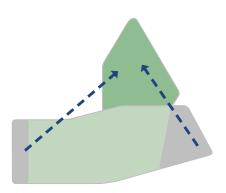


GREENWAY LINK WITH PUBLIC STREET

URBAN PLAZA

GREENWAY LINK WITH RESIDENTIAL FRONTAGE

KEY COMPONENTS



Reconfigured + Expanded Borden Park



Develop Greenway Linkages



Develop Transit Village Urban Plazas

GENERAL POLICIES

- Apply CPTED Principles (lighting, sightlines)
- Apply Access Design Guide (seating, universal design, surfaces)
- + Apply Child-Friendly Strategy
- Apply Winter Cities Design (programming, infrastructure, etc)
- Apply Age-Friendly Action Plan/ Design
- Apply BREATHE functionality themes: ecology, celebration, wellness
- + Consider Fresh: Edmonton's Food + Agricultural Strategy
- Consider Historic Resources
 Management Program + Plan
- Consider Community + Recreation Facility Master Plan
- + Consider Live Active Strategy
- Consider Dogs in Open Spaces
 Strategy
- Engage with Indigenous Partners to incorporate cultural + wellness elements into the design of open space

What do you like about the proposed open spaces and amenities?

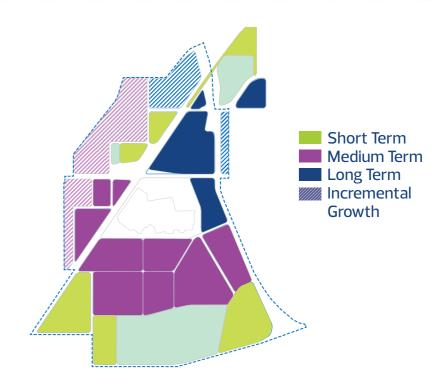
Do you have any concerns about the proposed open spaces and amenities?

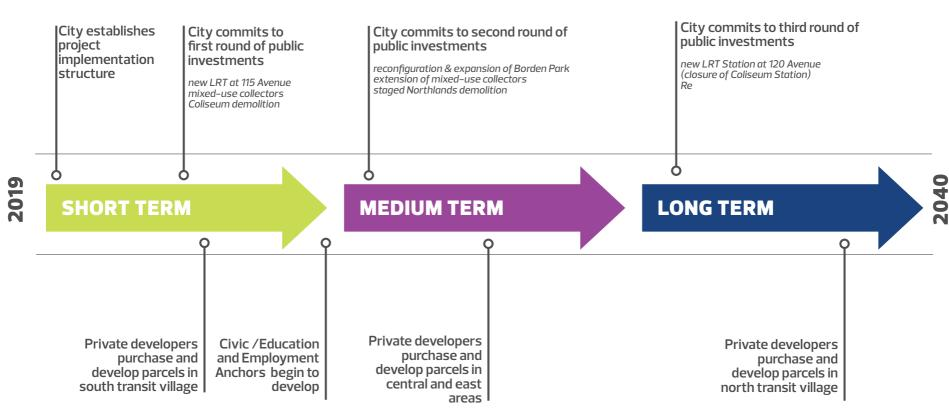
IMPLEMENTATION

The City of Edmonton Exhibition Lands project office will create an Implementation Strategy for the Planning Framework.

Phasing of Development & Improvements

The Exhibition Lands Planning Framework establishes a vision that will be developed over the next twenty years. A formal implementation plan will be developed internally upon approval of the final Planning Framework.





Future Engagement

Upon completion of the Planning Framework, the Plan will go to Council and Public Hearing in Fall 2019.

Additional engagement will be conducted throughout implementation of the Planning Framework, including but not limited to:

- Design of new portion of Borden Park
- Master Plan process
 for each development site

Visit the project website to stay up to date on the progress and future engagement opportunities.

ExhibitionLands.edmonton.ca

Thank you for your participation throughout this project!

WHAT DO YOU THINK?

Do you support the overall concept and new vision for the Exhibition Lands?